

## **NOAA** West Watch

# Reporting Regional Environmental Conditions & Impacts in the West

**November 27, 2018** 

## Call Agenda



- Project Recap & Updates (Dan McEvoy)
- El Niño and Regional Climate brief (Dan McEvoy)
- Guest speaker: Dr. Nina Oakley, California post-fire debris flow hazards heading into winter 2018/2019
- IOOS Nearshore Conditions brief (Jan Newton, Alex Harper)
- Discussion Environmental conditions and impacts reporting (All)
  - Additional impacts to share?
  - Future guest speaker or thematic issue of interest?

## **Project Recap and Updates**

Ocean Observing System Regional Associations.

NOAA West Watch bi-monthly webinars are a project of the NOAA Western Regional Collaboration Team (NOAA West), in partnership with the Western Regional Climate Center with standing contributions from the three Integrated

- Initiated in 2015, evaluated in 2016 and re-instated as a bi-monthly offering in 2018. Current goals:
  - Serve as forum for bring together NOAA staff and partners from across the agency and region to share information about regional scale environmental observations and impacts on human systems.
  - Help facilitate interdisciplinary connections and the exchange of information among agency staff and partners on regional climatic and oceanic conditions, particularly departures from normal.

These webinars are not formal public releases of data.

## **Project Recap and Updates**



- This is the first webinar offering for Fiscal Year 2019 and the Western Regional Climate Center has taken over leading the webinars
- NOAA West has provided funding to the Western Regional Climate Center to offer three more in Fiscal Year 2019 (November, January & Spring/Summer timeframe). Next webinar: January 22<sup>nd</sup>, 1-2PM PDT/ 2-3PM MDT.
- 2019 is a transitional year. The team is investigating options for permanent hosting. If no permanent host and/or operational funding is found, these webinars will conclude at the end of summer, 2019.
- Request: If you find these webinars helpful, or if you have ideas of in-region entities that may be open to taking on this webinar please let me know: (mcevoyd@dri.edu).

### **Reminder: NOAA West Watch Survey**



- Survey closes THIS FRIDAY, November 30
- PLEASE complete if you haven't done so already

## **Call Agenda**



- Project Recap & Updates (Dan McEvoy)
- El Niño and Regional Climate brief (Dan McEvoy)
- Guest speaker: Dr. Nina Oakley, California post-fire debris flow hazards heading into winter 2018/2019
- IOOS Nearshore Conditions brief (Jan Newton, Alex Harper)
- Discussion Environmental conditions and impacts reporting (All)
  - Additional impacts to share?
  - Future guest speaker or thematic issue of interest?

## California Wildfires: Climate and Drought Context





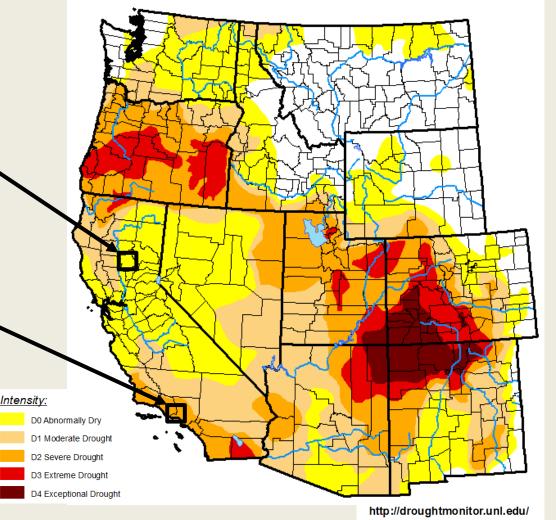
- Start: November 8
- 153,336 acres
- 18,793 structures destroyed
- 85 deaths
- 249 missing
- D0 Abnormally Dry

#### Woolsey Fire:

- Start: November 8
- 96,949
- 1,643 structures destroyed
- 3 deaths
- D2 Severe Drought

#### November 6, 2018 Released Thursday, Nov. 8, 2018

(Released Thursday, Nov. 8, 2018) Valid 7 a.m. EST

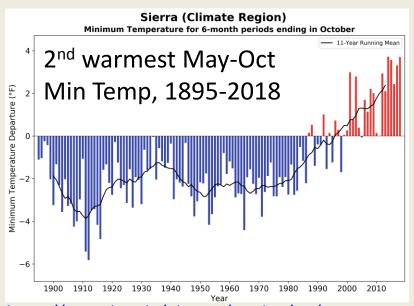


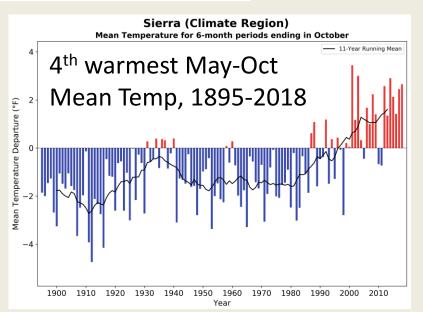
## California Wildfires: Climate and Drought Context





http://scacis.rcc-acis.org/





## California Wildfires: Climate and Drought Context

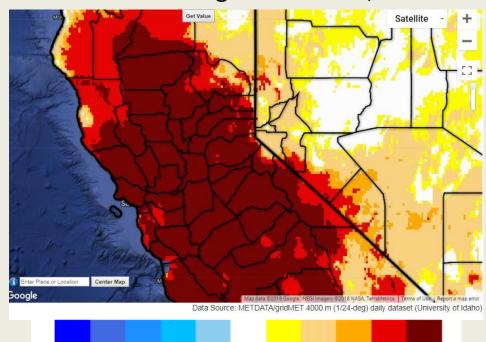


# Energy Release Component Sac Valley/Foothills



- Reflects contribution of live and dead fuels to potential fire intensity
- Record high values in week leading up to Camp Fire

Evaporative Demand Drought Index 2-weeks ending November 8, 2018



- Temperature, humidity, wind, and solar radiation
- Reflects the drying power of the atmosphere

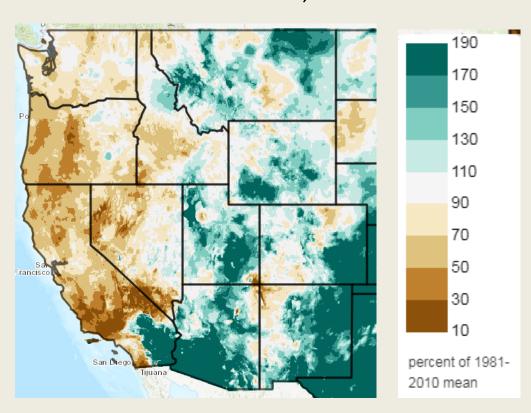
https://gacc.nifc.gov/oncc/fuelsFireDanger.php

## **Precipitation**



Precipitation % of Normal November 19 – November 25, 2018

Precipitation % of Normal October 1 – November 25, 2018

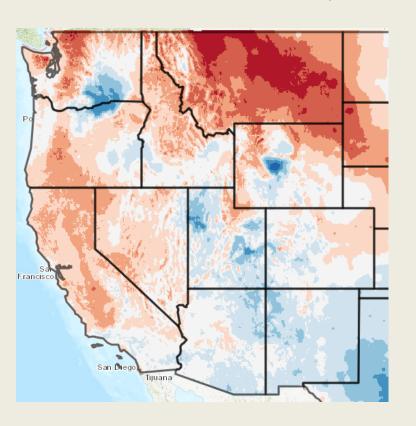


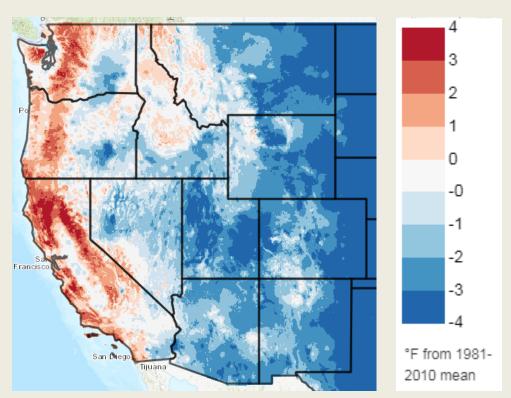
### **Temperature**



Mean Temperature Anomaly November 19 – November 25, 2018

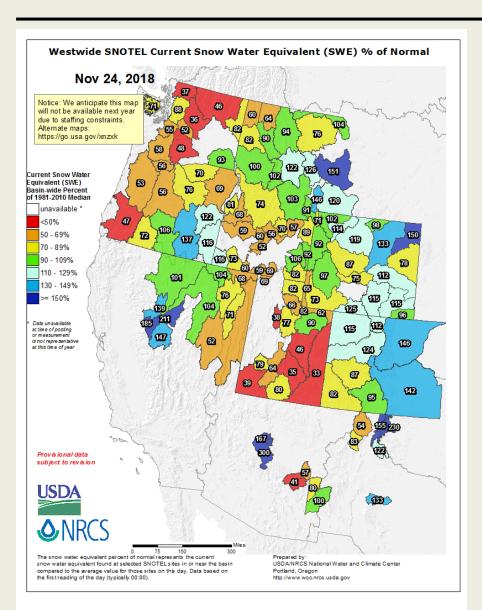
Mean Temperature Anomaly October 1 – November 25, 2018





## **Snowpack**





## Colorado ski resorts open early for the first time in nearly 10 years



Accuweather.com November 7, 2018 Photo: Keystone Resort

#### **ENSO Status**



- ENSO Alert System Status: El Niño Watch
- ENSO-neutral conditions are present.\*
- Equatorial sea surface temperatures (SSTs) are above average across most of the Pacific Ocean.
- El Niño is expected to form and continue through the Northern Hemisphere winter 2018-19 (~80% chance) and into spring (55-60% chance).\*

Credit: CPC

\* Note: These statements are updated once a month (2<sup>nd</sup> Thursday) in association with the ENSO Diagnostics Discussion, which can be found here:

http://www.cpc.ncep.noaa.gov/products/analysis\_monitoring/enso\_advisory/.

## Niño Region SST Departures (°C) Recent Evolution



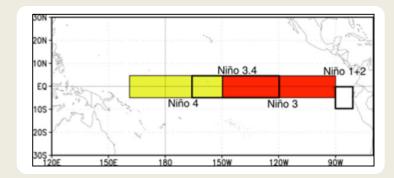
#### The latest weekly SST departures are:

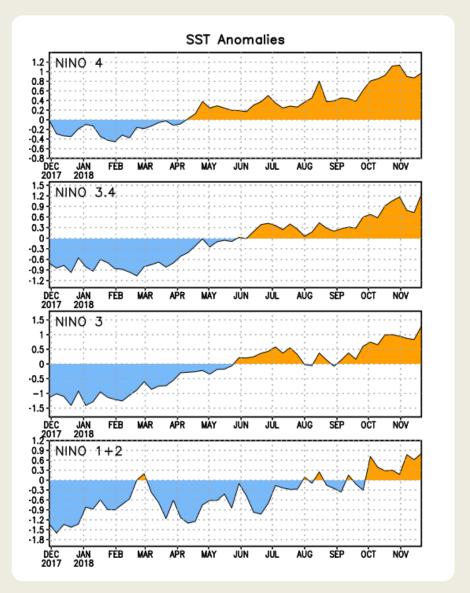
Niño 4	1.0ºC
--------	-------

Niño 3.4 1.3ºC

Niño 3 1.3ºC

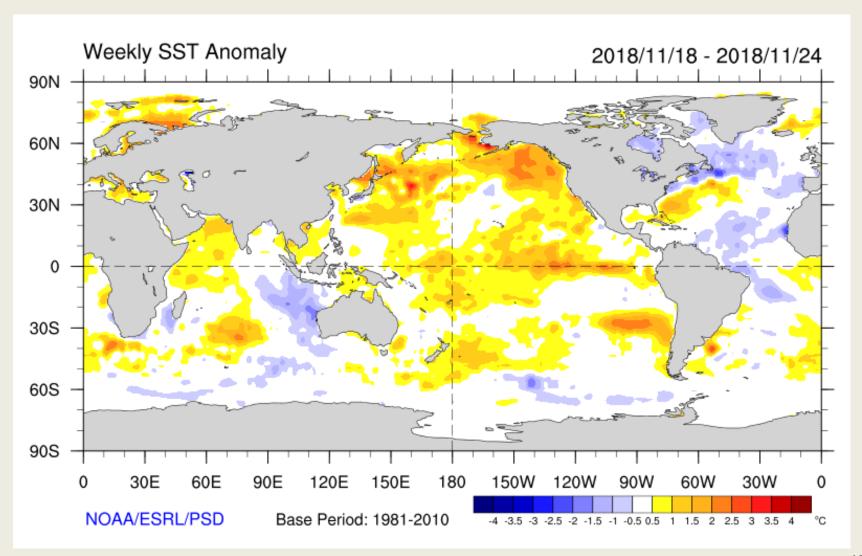
Niño 1+2 0.8ºC





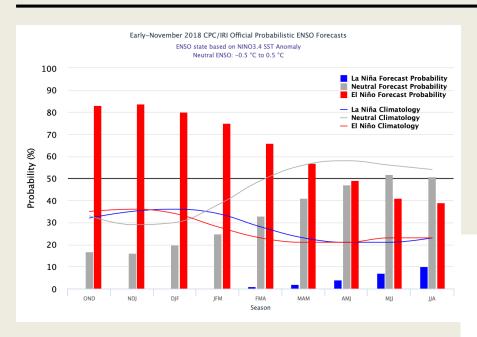
## **Current Sea Surface Temperatures**





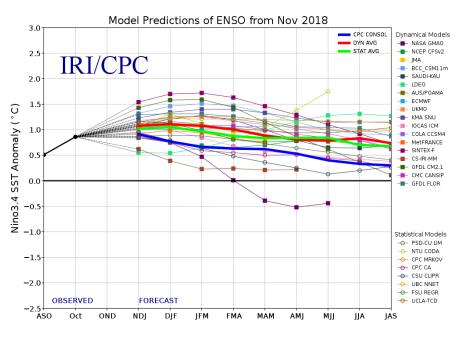
#### **ENSO Forecasts**





#### CPC/IRI El Nino forecast:

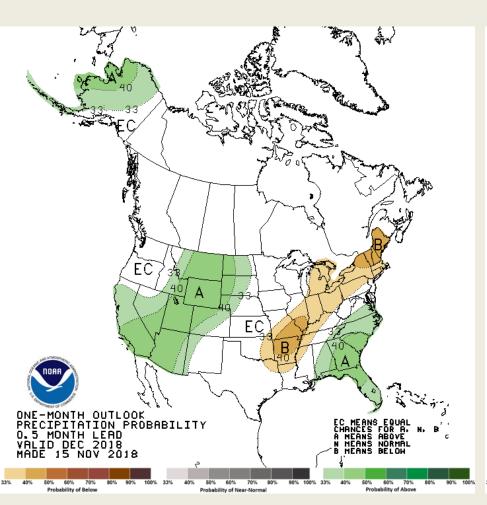
NMME models + other dynamical models + statistical models

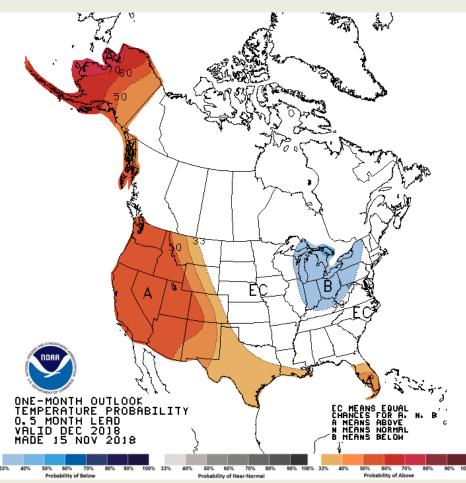


Source: CPC/IRI

#### **December U.S. Forecasts**



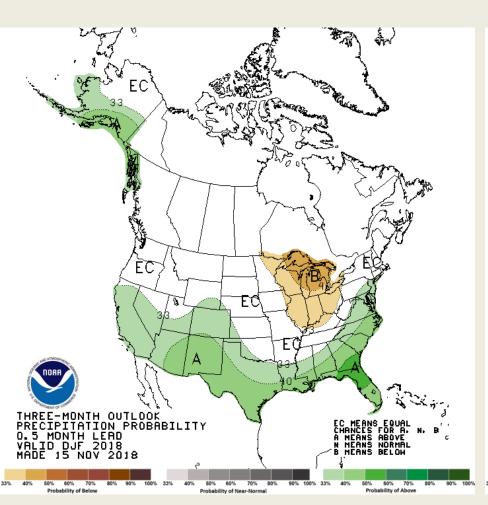


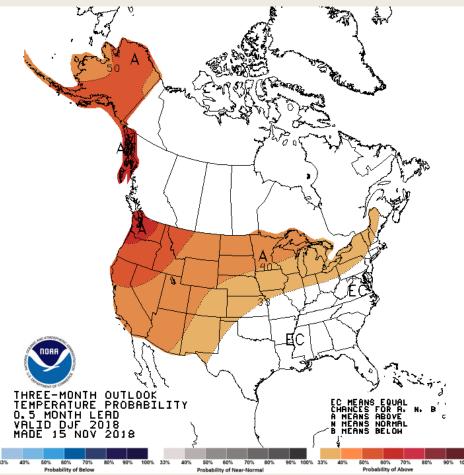


Source: NOAA/CPC

## **December-February Forecasts**







## **Call Agenda**



- Project Recap & Updates (Dan McEvoy)
- El Niño and Regional Climate brief (Dan McEvoy)
- Guest speaker: Dr. Nina Oakley, California post-fire debris flow hazards heading into winter 2018/2019
- IOOS Nearshore Conditions brief (Jan Newton, Alex Harper)
- Discussion Environmental conditions and impacts reporting (All)
  - Additional impacts to share?
  - Future guest speaker or thematic issue of interest?

# California post-fire debris flows hazards heading into winter 2018/2019



Atmospheric river influenced post-fire debris flow near Santa Barbara, CA, Jan 20 2017

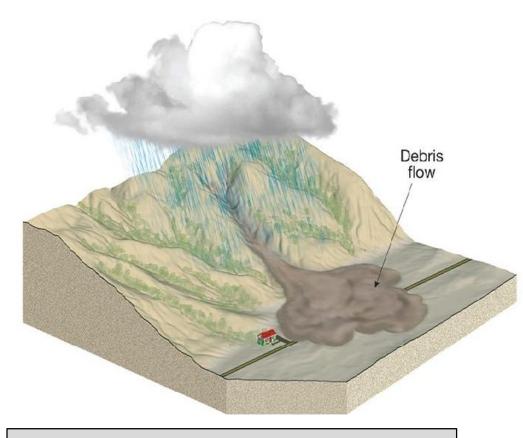




## What is a post-fire debris flow?







Triggered by short-duration, highintensity rainfall

15-min intensity typically best predictor of debris flow activity

1

## Shallow landslide v. post-fire debris flow

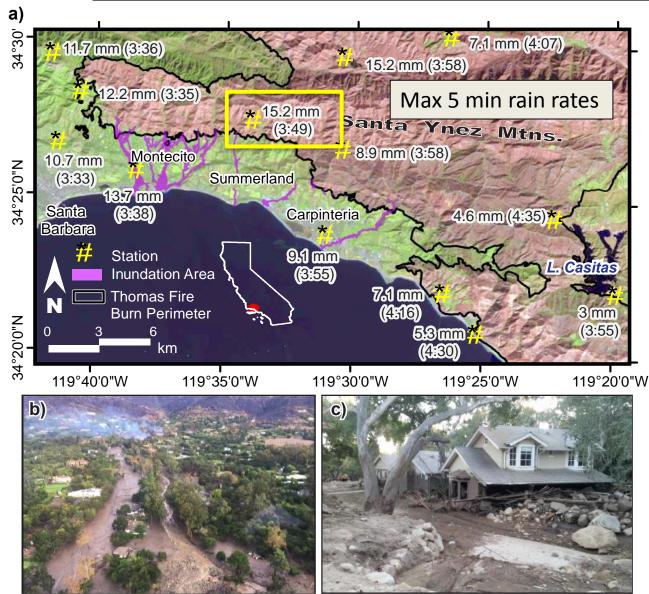


Shallow landslides → debris flows in San Francisco Bay Area *Photo: J.A. Coe, USGS*Note distinct material source region.
Likelihood related to antecedent moisture.



Looking down on Cold Spring Cyn in Feb 2018, Thomas Fire burn area. No distinct source region. Likelihood NOT related to antecedent moisture.

#### 9 Jan 2018 Montecito Debris Flow



1/9 Maximum rain rates:

5 min: 0.6 in

15 min: 1.03 in

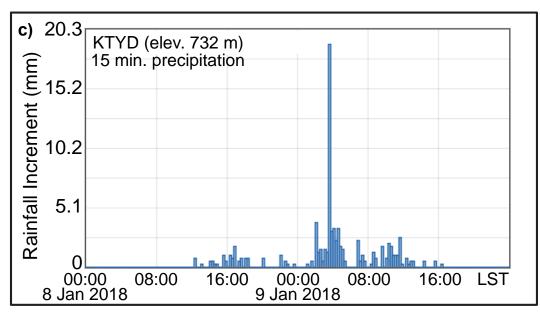
Highest ever recorded in


SB county:

5 min: 0.72 in

15 min: 1.39 in

## 9 Jan 2018 event precipitation





Most rainfall in storm fell in very short duration 2-day rainfall totals in 2-5 inches, moderate for area

Debris flow hazard persists on Thomas Fire burn area!

## Post-fire runoff/debris flow impacts

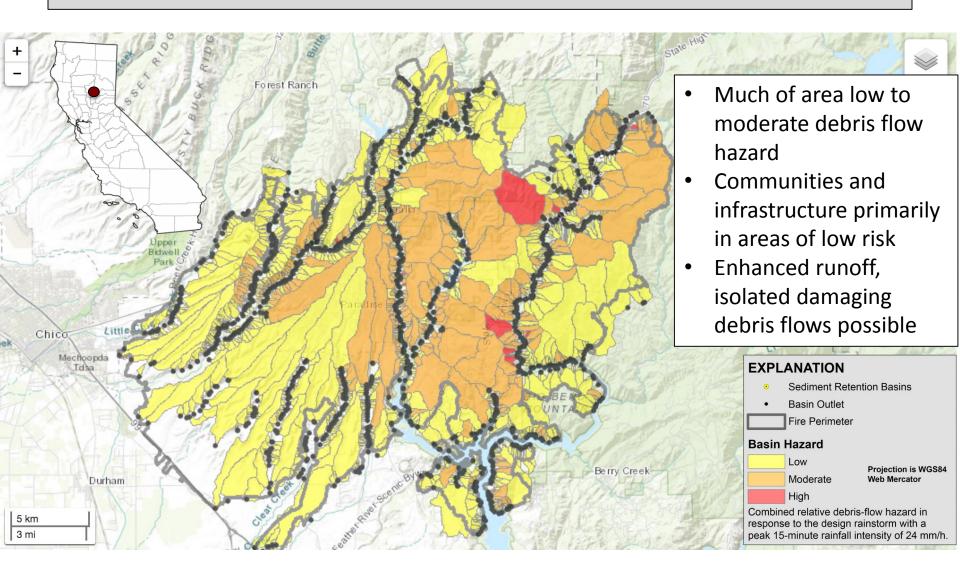
- Debris flows threaten life, property, and infrastructure
- Water quality
- Increased erosion
- Contaminants/turbidi ty can have ecosystem impacts



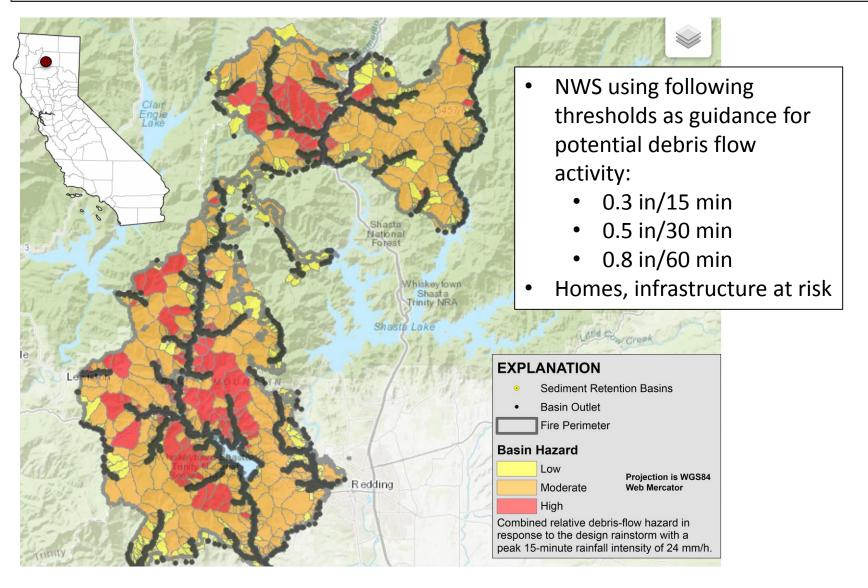
Dead rainbow trout in Big Tujunga watershed following 2009 Station Fire in southern CA. Photo: USGS

 Debris flow impacts commonly occur in first year after fire, burn area susceptible 2-5 years

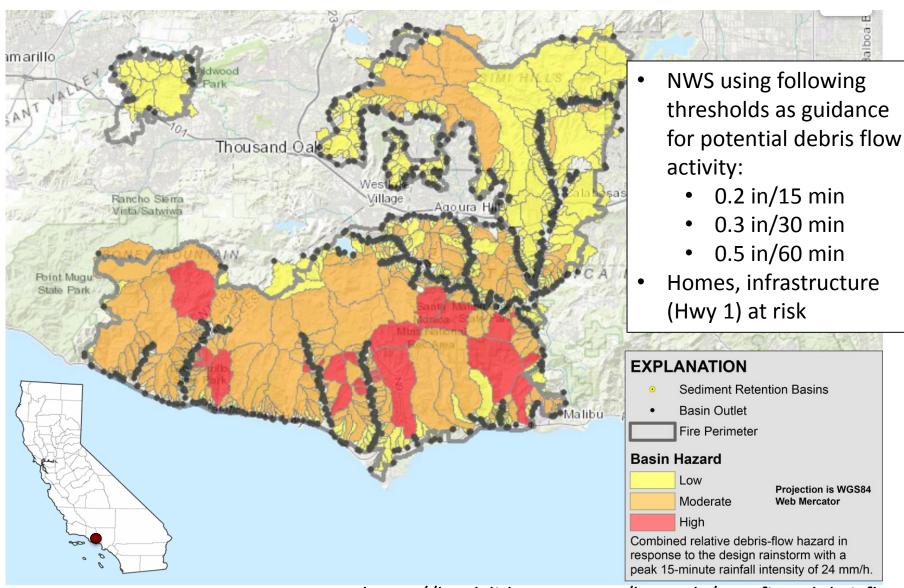
## USGS Preliminary Hazard Assessment: Camp Fire



## USGS Preliminary Hazard Assessment: Carr/Herz



## **USGS Preliminary Hazard Assessment: Woolsey**



# High-intensity rainfall

- A couple days out, can identify potential for high-intensity rainfall in storm
- Very difficult to assess whether it will intersect with burn area, <1 to several hours out
- Weather models can struggle with timing, location of intense rainfall



## Take-Home Messages


- Recent burn areas in CA at risk for enhanced runoff, impactful flooding, and debris flows
- Do not need "big storm" for damaging debris flow, just short-duration, high-intensity rainfall
- Large/destructive fire not necessarily greater debris flow hazard
  - Burn severity, geology, topography, values at risk
- If in area of potential concern:
  - Pay attention to NWS forecasts, watches, warnings
  - Heed warnings from your state, county, local officials

## **Call Agenda**



- Project Recap & Updates (Dan McEvoy)
- El Niño and Regional Climate brief (Dan McEvoy)
- Guest speaker: Dr. Nina Oakley, California post-fire debris flow hazards heading into winter 2018/2019
- IOOS Nearshore Conditions brief (Jan Newton, Alex Harper)
- Discussion Environmental conditions and impacts reporting (All)
  - Additional impacts to share?
  - Future guest speaker or thematic issue of interest?

Northwest
Association of
Networked
Ocean
Observing
Systems



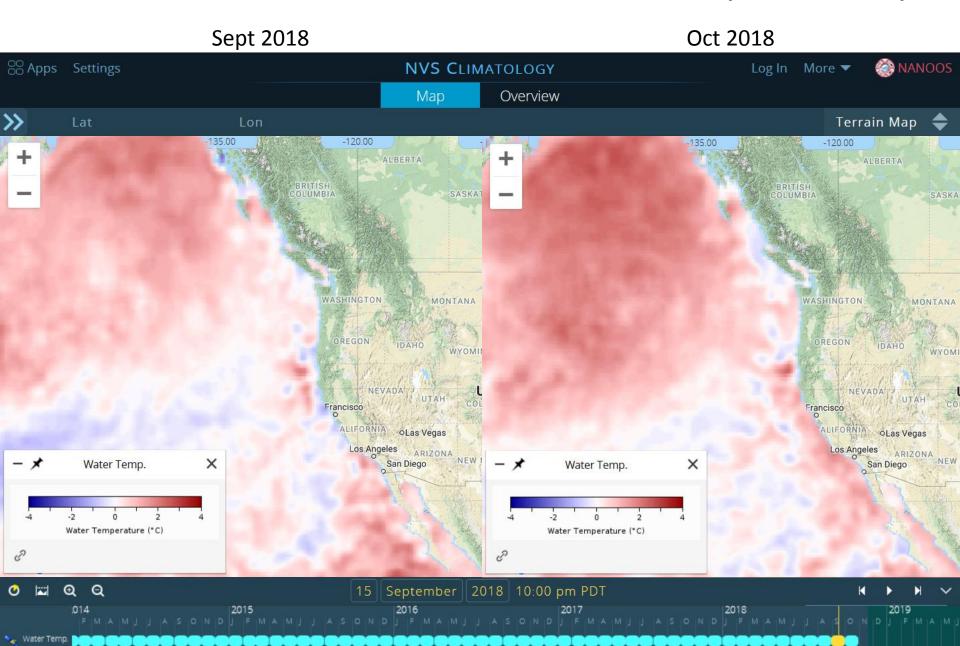
NOAA West Watch Update 27 November 2018: Washington / Oregon Observations

Jan Newton, NANOOS Executive Director

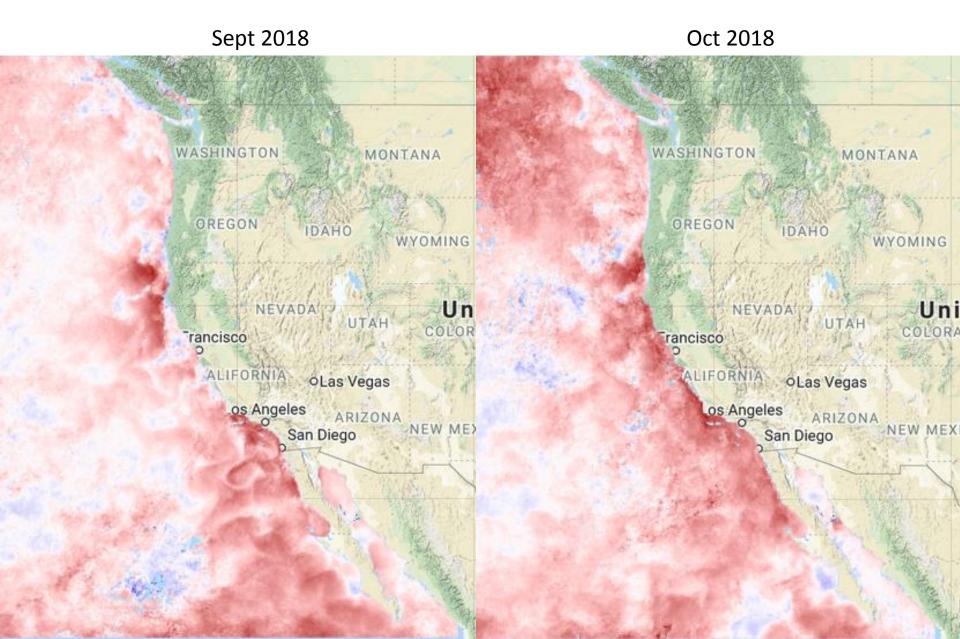


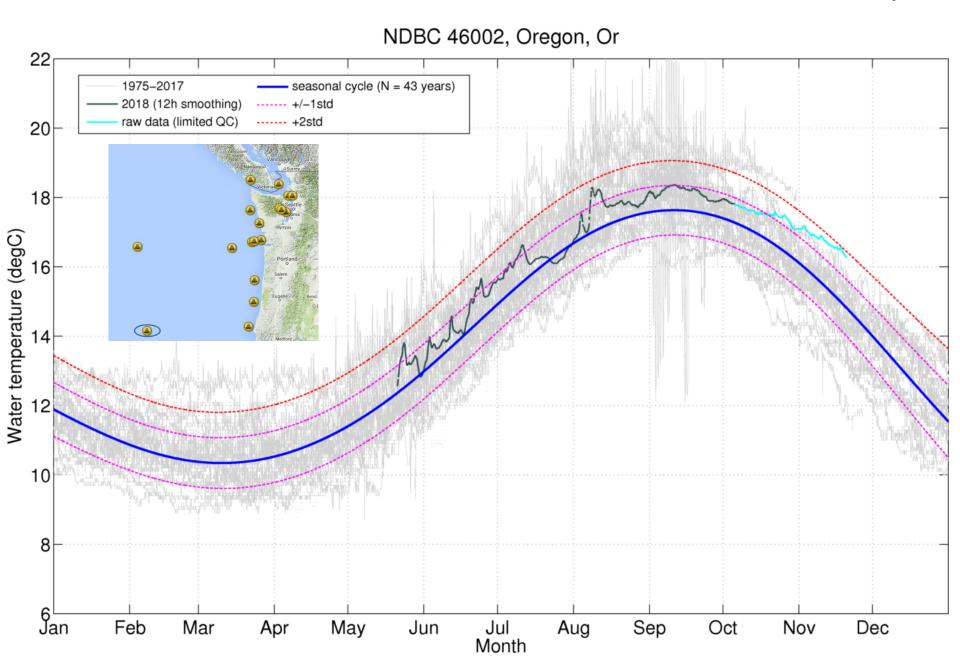
www.nanoos.org

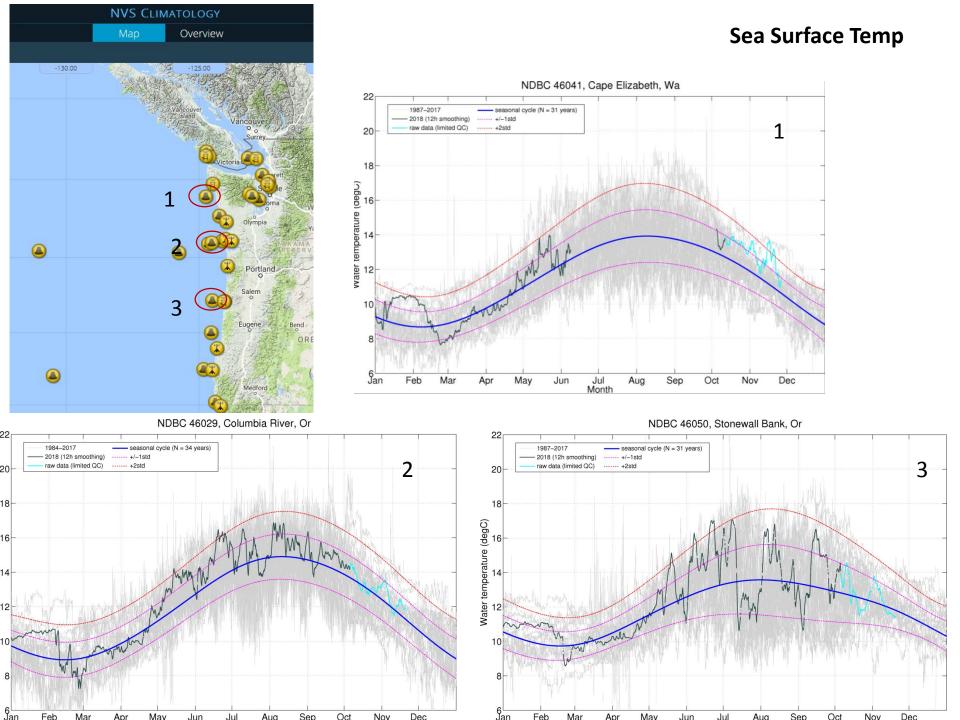
#### **Sea Surface Temperature Anomaly**



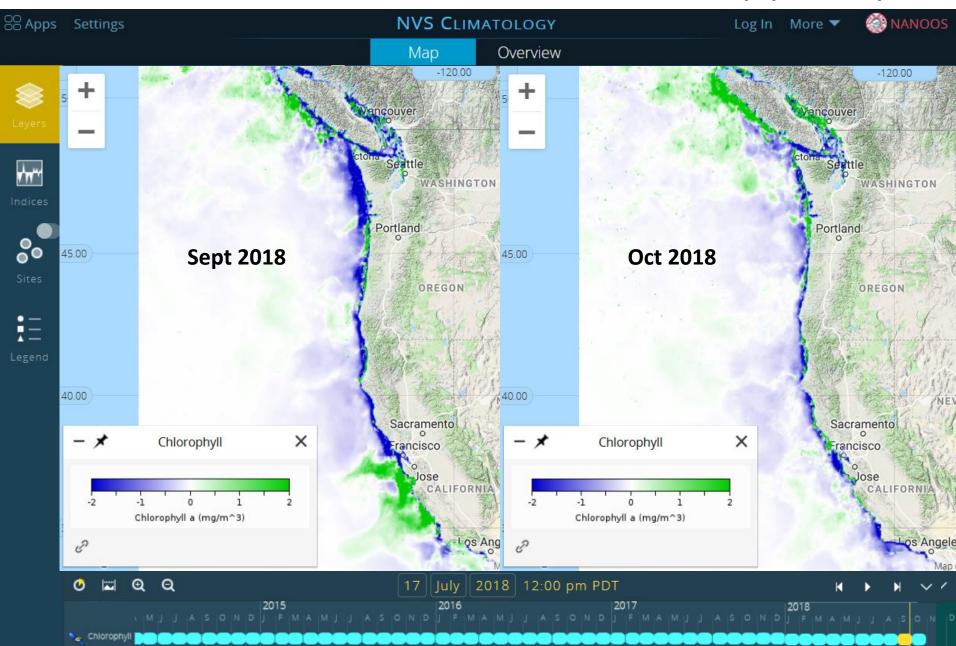
#### **Sea Surface Temperature Anomaly**

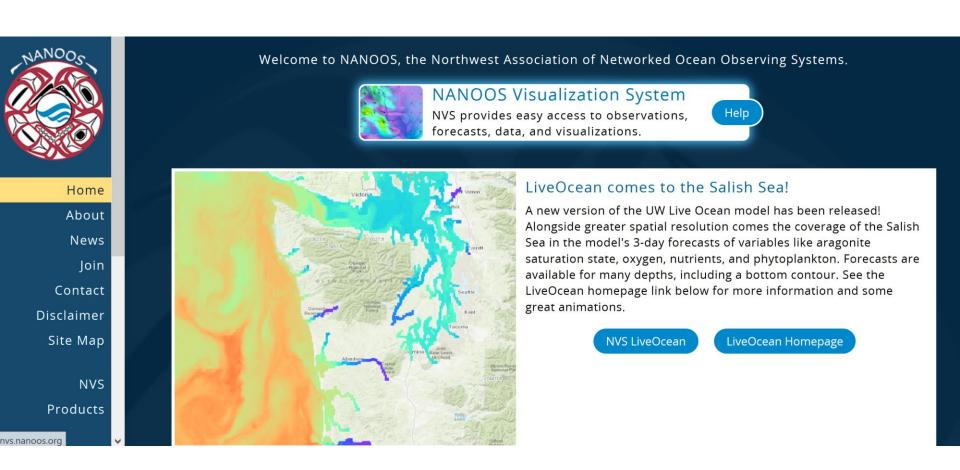


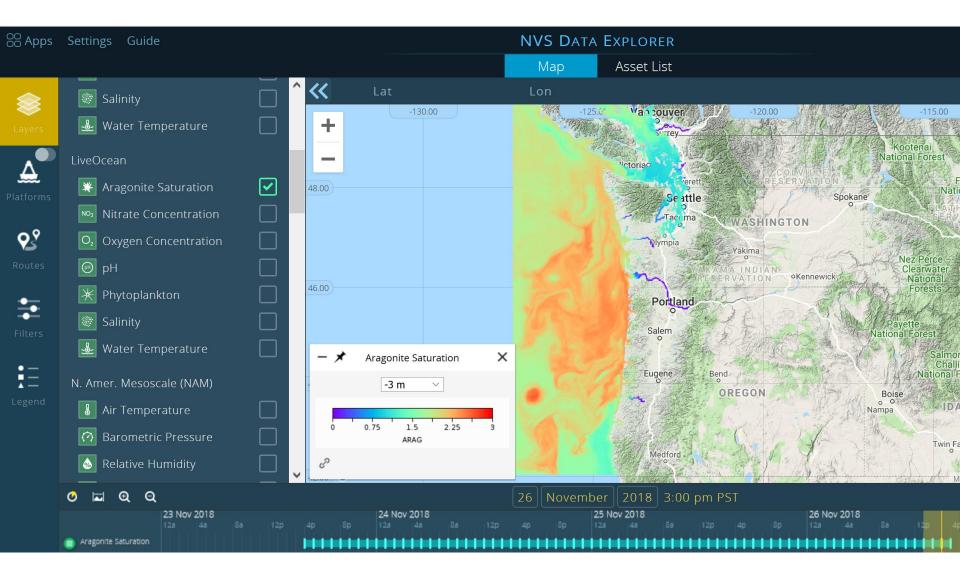


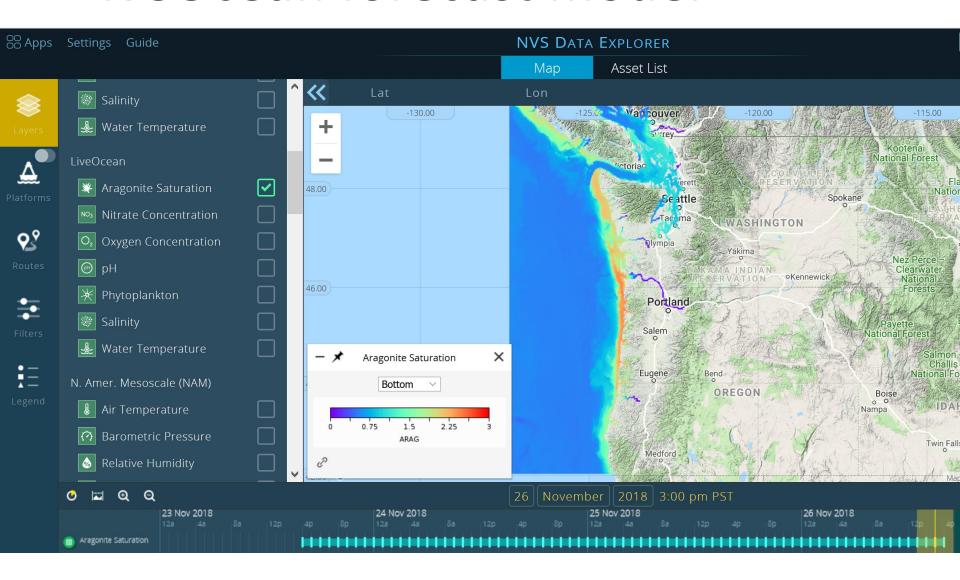


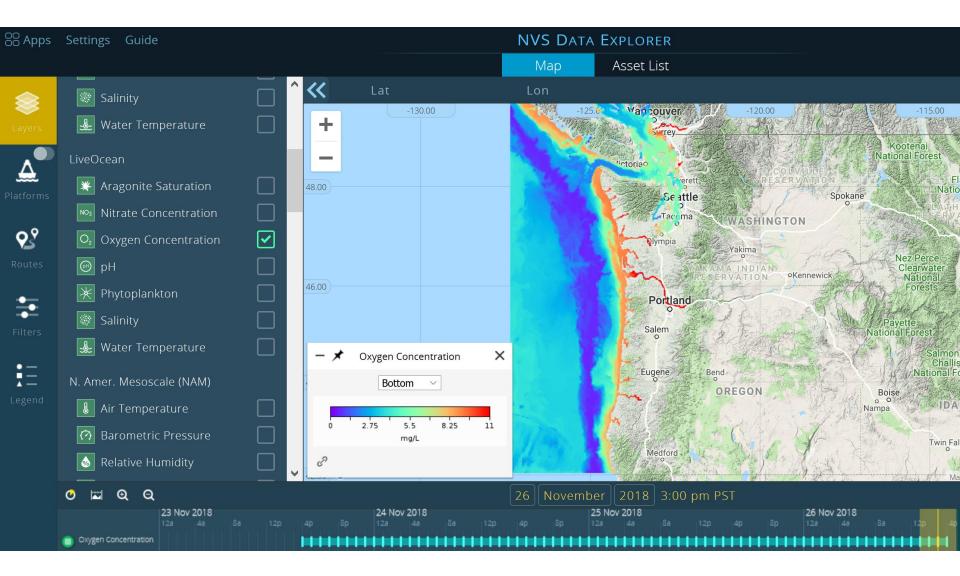
#### **Chlorophyll Anomaly**

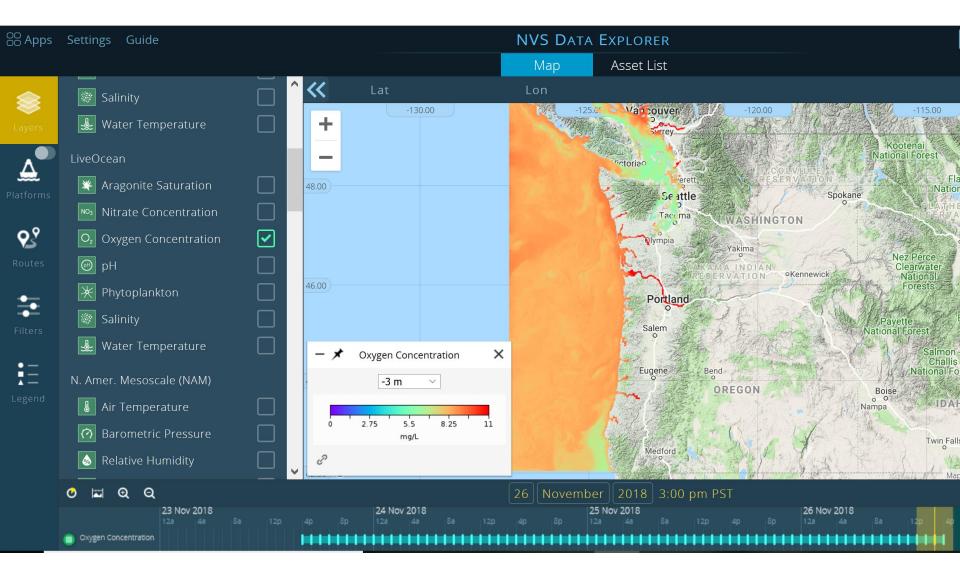


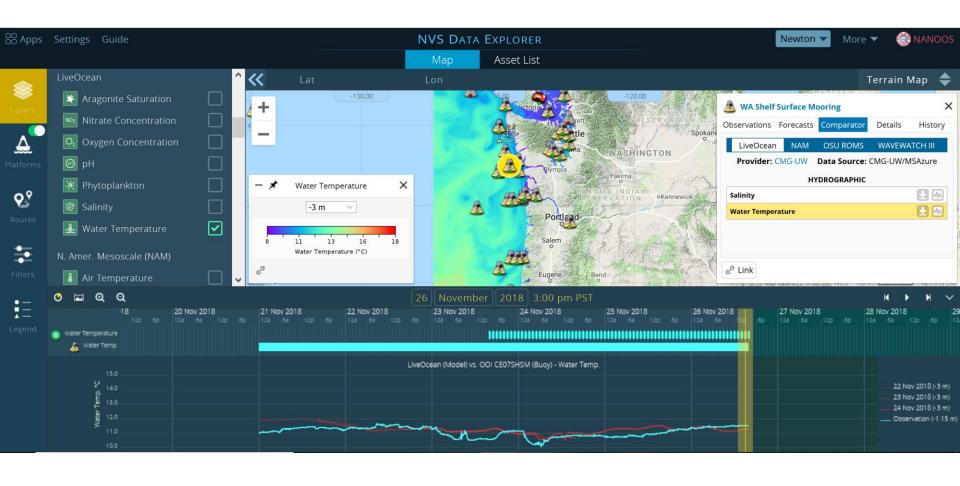












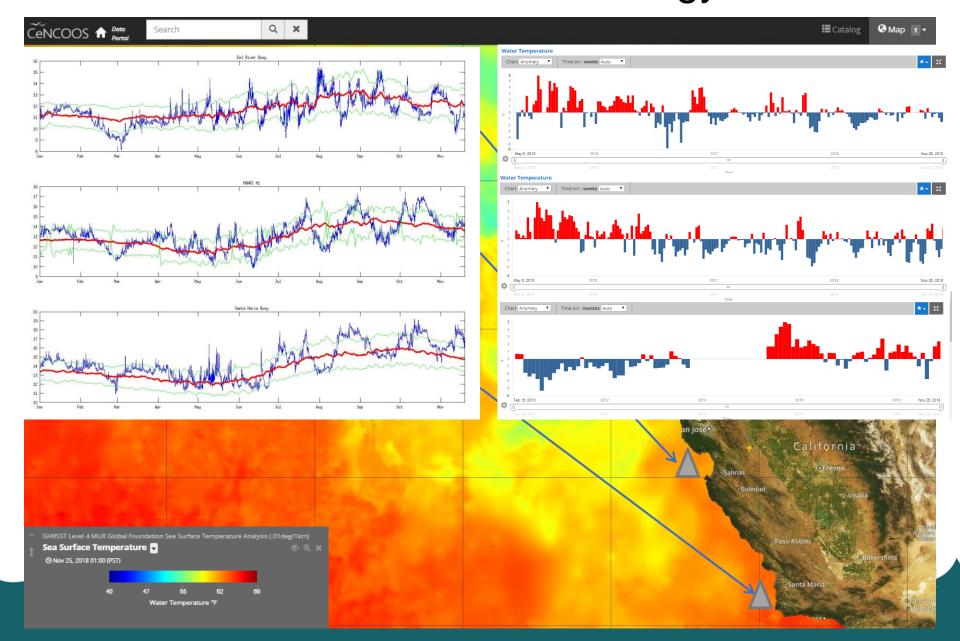




# NOAA West Watch Update: Central & Northern California Update

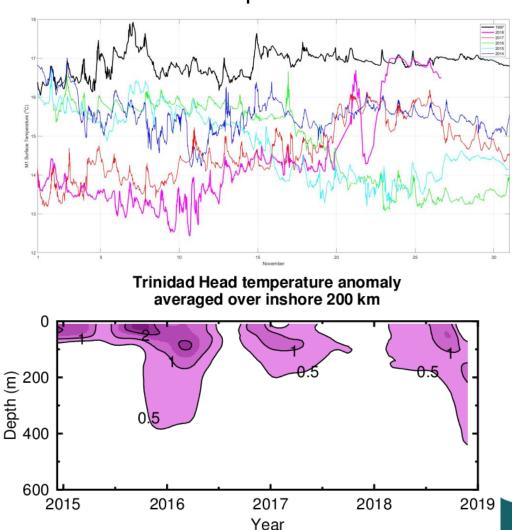
Presented by: Alex Harper, CeNCOOS Program Manager

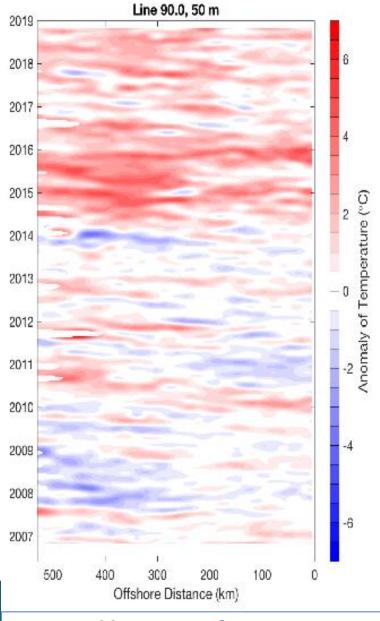
# **CeNCOOS Climatology**



# El Nino/Warm Anomaly Watch on the CA Coast

- Recent warming in Monterey Bay
- Trinidad Head temperature anomalies






Jack Barth, OSU: Jack.barth@oregonstate.edu

### California Camp Wildfire

- 100% contained within 153,336 acres
- Potential for mudslides with winter storms approaching

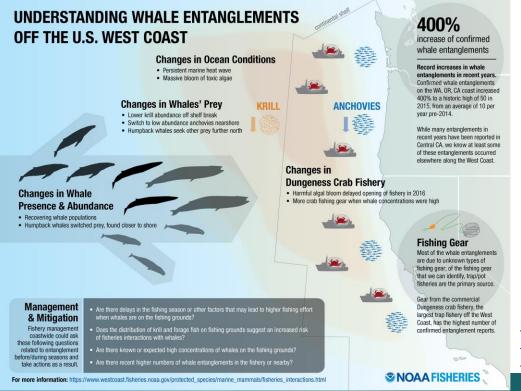
COAMPS® Real-Time Forecasts for Central and Northern California in Support of the Central & Northern California Ocean Observing System (CeNCOOS) Forecast starting at 2018112612 Surface fields with hourly output 2mTemp 2mRH Precip PrecipAC Cloud Top Cloud Base LWP Hourly Precip(mm), 10m Winds(kts), 48H from 2018112612 Valid at 1200 UTC 28 NOV 2018, COAMPS 4km 40N 0.25

Large quantities of smoke from several destructive fires in California obscure the Pacific Ocean to the southwest of that state in the above 11 November 2018 Suomi-NPP/VIIRS composite.



#### **Dungeness Crab in California**

- The Dungeness crab (Metacarcinus magister) season is open from Nov 3, 2018 through June 30, 2019 south of the Mendocino-Sonoma county border and through July 30, 2019 north of the Mendocino-Sonoma county border.
- The opening of the commercial Dungeness crab fishery from Bodega Head, Sonoma County north to the Sonoma/Mendocino county line was delayed due to elevated levels of domoic acid.



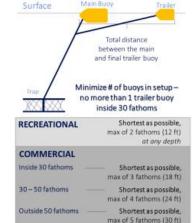
# California Dungeness Crab Fishing 2018-19 Best Practices Guide to Minimize Whale Entanglement Risk



The National Marine Fisheries Service (NMFS) has confirmed a significant increase in reports of large whale entanglements over the last few years, specifically in California Dungeness crab fishing gear. This situation threatens the stability of the fishery and coastal fishing communities. Shifts in fishing practices toward increased surface line and the use of multiple surface buoys have been observed. Review of documented entanglements show a potential connection between slack surface line and the number of trailer buoys contributing to whale entanglements. In response, a Working Group developed this Best Practices Guide to highlight voluntary actions believed to be an important step towards reducing the risk of whale entanglement in commercial and recreational fishing gear. New regulatory measures limiting gear at the surface are currently in place for the 2018-2019 California commercial Dungeness crab season.



#### Buoy Setup: Best Practices (Recommended)



#### Buoy Setup: Regulations 2018-19 Dungeness Crab Season



https://nrm.dfg.ca.gov/FileHandler.ashx?DocumentID=150177&inline&fbclid=lwAR0\_06YNYofCoo2O2uthcq\_NRRoFb1ajQyO6rR8N8wnZFOkYpGEBG5yNDek



# Thank you!

Email Alex Harper at <a href="mailto:aharper@mbari.org">aharper@mbari.org</a>













# U.S. West Coast Biological Observations Workshop NANOOS-CeNCOOS-SCCOOS ATN-MBON-OTN

November 7-9, 2018
Hotel Paradox
Santa Cruz, California

# WORKSHOP OBJECTIVES

- Identify and prioritize stakeholder monitoring and observational needs in the West Coast Region
- Identify the existing observing assets and capabilities in the Region
- Document stakeholder specific uses of telemetry/biodiversity data
- Identify the infrastructure and data management challenges and opportunities that exist in this Region

# **WORKSHOP AGENDA**

#### Day 1 (Weds. Nov 7, 2018)

7:30 - 8:30 Check-in, light breakfast

8:30 - 8:45 Welcome, introductions, review objectives/agenda — Henry Ruhl, Director, CeNCOOS & Bill Woodward, U.S. ATN Coordinator

8:45 - 9:15 Overview of ATN, MBON and OTN Programs

- . Animal Telemetry Network Bill Woodward, U.S. ATN Coordinator
- Marine Biodiversity Observation Network Gabrielle Canonico, U.S. IOOS
- Ocean Tracking Network Fred Whoriskey, Exec. Director OTN

9:15 - 10:15 Session 1, RESEARCH SECTOR Moderator: Dan Costa

- Barbara Block Hopkins Marine Station, Stanford University
- Bob Miller Marine Science Institute, UC Santa Barbara
- Barb Lagerquist Marine Mammal Institute, Oregon State University

Group Discussion

10:15 - 10:30 Break

10:30 - 11:30 Session 2, NATURAL RESOURCE/CONSERVATION MANAGEMENT SECTOR Moderator: Gabrielle Canonico

- Donna Schroeder BOEM Pacific Region Lead, Santa Barbara Channel
- . Andrew DeVogelaere Monterey Bay National Marine Sanctuary
- Steve Weisberg Southern California Coastal Water Research Project

Group Discussion

11:30 - 12:30 Session 3, COMMERCIAL/PRIVATE SECTOR Moderator: Henry Ruhl

- Justin Luedy Port of Long Beach
- Pete Nelson H.T. Harvey & Associates
- Nancy Black Monterey Bay Whale Watch

Day 3 (Fri. Nov 9, 2018)

8:00 - 9:00 Breakfast

9:00 - 9:30 <u>U.S. IOOS Vision & Strategy for an Integrated Sustained Biological</u> Observing System

Carl Gouldman – Director, U.S. Integrated Ocean Observing System Program
Office

9:30 - 10:30 WEST COAST INTEGRATED OBSERVING SYSTEM: EXAMPLES, OPPORTUNITIES and VISIONS Moderator: Woody Turner

- Pete Raimondi MARINe, UC Santa Cruz
- Ralf Goericke <u>CalCOFI</u>-SIO Supervisor, IOD/Scripps Institution of Oceanography
- Joshua Brown Western & Pacific Regional Program Coordinator at NOAA Sea Grant
- Bill Douros National Marine Sanctuaries West Coast Region Director

Group Discussion

10:30 - 10:45 Break

10:45 - 11:30 PLENARY DISCUSSION — Vision for a U.S. West Coast Biological Observing Network

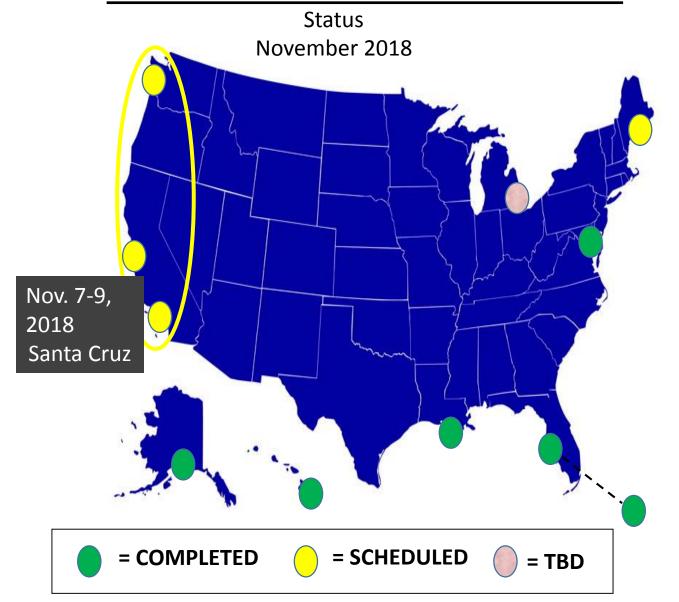
11:30 - 12:00 WRAP UP/NEXT STEPS

12:00 WORKSHOP CLOSES. Lunch provided.

Group Discussion

https://www.cencoos.org/about/events/2018/atn-mbon-otn-biological-observation-workshop

# WORKSHOPS TO ID PRIORITY ANIMAL TELEMETRY OBS AND ASSETS



## ATN GOAL

To maximize the benefits from the considerable amount of Marine Animal Telemetry Infrastructure and Expertise that exists in the U.S. but that currently is limited in its coordination and connectivity













# THREE ATN COMPONENTS

- ✓ BUILD ALLIANCES AND COLLABORATIONS
- ✓ PROVIDE TELEMETRY
   DATA MANAGEMENT
   & DELIVERY WITH AN
   OPERATIONAL DAC
- ✓ SUPPORT

  STAKEHOLDER REQ'D

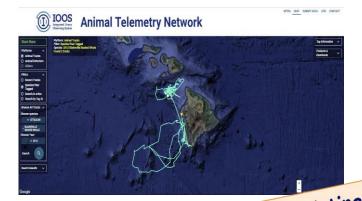
  BASELINE ANIMAL

  TELEMETRY

  OBSERVATIONS









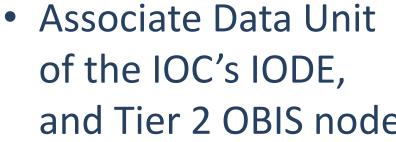
"Help to keep existing efforts going and to add to them as needed and defined through our Workshops and our ATN Steering Group"



# OTN infrastructure and data system

- Global acoustic telemetry infrastructure
- World class glider and data teams
- of the IOC's IODE, and Tier 2 OBIS node










### Marine Biodiversity Observation Network (MBON)

#### **MBON** is:

A long-term, multi-sector (federal, academic, NGO, etc.) network to observe marine life and ecosystem interactions – how those are changing and how that affects us.



Courtesy: MBARI

















#### **MBON Core Activities**

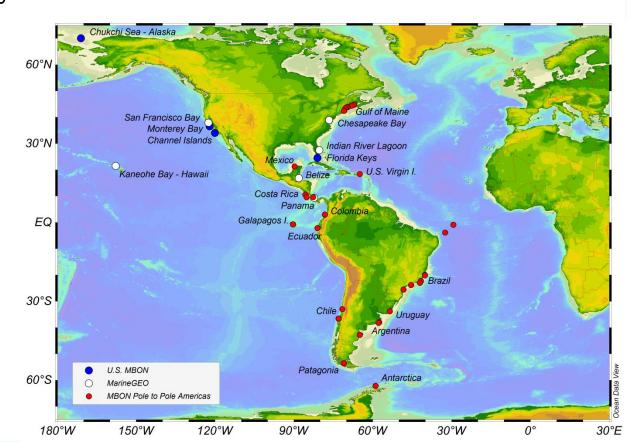


- Integrate existing monitoring, fill gaps
- Integrate remote sensing with in situ observations
- Advance new approaches (Seascapes, eDNA, imagery)
- Share protocols and data
- Meet user needs



#### **US MBON Demonstrations**

- 2014 initial demos: Santa Barbara Channel; Arctic; Sanctuaries (Florida Keys, Flower Garden Banks, Monterey Bay)
- ~17M: NASA, NOAA, BOEM, NSF, Shell Oil
- US IOOS full-time leadership
- USGS, Smithsonian/MarineGEO partnership
- Global contributions



#### **MBON-ATN-OTN Commonalities**

- Building communities through alliances and collaborations
- Supporting baseline observations
- Advancing data management and delivery
- Meeting user and stakeholder needs
  - Research
  - Resource management and conservation
  - Federal/state/tribal agencies
  - Commercial and private sector (eg energy, recreation, health)
  - Public outreach and education



# Integrated Bio Obs - Visioning

- Together we can advance "IOOS Biology"
- Need both regional and national leadership & commitment
- Understanding regional needs and capabilities for animal telemetry and biodiversity information is key
- West Coast well position to lead nationally and even globally

#### Next steps:

- Establish a steering committee (completed)
- Develop a west coast "vision" and framework for a biological observing network
- Organize additional, targeted workshops as needed



# \*\* ATN SEAL OF APPROVAL\*\*



THANK YOU!

#### **Call Agenda**



- Project Recap & Updates (Dan McEvoy)
- El Niño and Regional Climate brief (Dan McEvoy)
- Guest speaker: Dr. Nina Oakley, California post-fire debris flow hazards heading into winter 2018/2019
- IOOS Nearshore Conditions brief (Jan Newton, Alex Harper)
- Discussion Environmental conditions and impacts reporting (All)
  - Additional impacts to share?
  - Future guest speaker or thematic issue of interest?

#### **California Wildfires**





Photo: Noah Berger/AP



Photo: USGS, Processing by Pierre Markuse



Photo: Kathleen Ronayne/AP

Other environmental impacts from fires?

Other non-fire impacts to report from the group?

#### **Reminder: NOAA West Watch Survey**



- Survey closes THIS FRIDAY, November 30
- PLEASE complete if you haven't done so already

#### **Call Agenda**



- Project Recap & Updates (Dan McEvoy)
- El Niño and Regional Climate brief (Dan McEvoy)
- Guest speaker: Dr. Nina Oakley, California post-fire debris flow hazards heading into winter 2018/2019
- IOOS Nearshore Conditions brief (Jan Newton, Alex Harper)
- Discussion Environmental conditions and impacts reporting (All)
  - Additional impacts to share?
  - Future guest speaker or thematic issue of interest?
- Next webinar: Tuesday, January 22<sup>nd</sup>